

Cap-Oeste updated June 2010

| <u>Patagor</u> | nia Gold | AGM VOTING | <u> 2010</u> | | | | |
|---------------------|--|---------------------------------|-------------------------------------|------------------------------|--|--|-----------------------------|
| | ORDINARY | | | | | SPECIAL | |
| | Resolution 1 Resolution 2 Resolution 3 | | Resolution 4 Resolution 5 | | Resolution 6 Resolution 7 | | |
| | Approval of Accounts | Reappointment of Carlos Miguens | Reappointment of Gonzalo Tanoira | Reappointment of Auditors | Allotment of Securities up to £1.35m | Allotment of Securities up to £1.35m w/o limits of Sec 570 | Adoption of New Articles |
| For | 406,371,004 | 387,621,004 | 406,357,004 | 406,369,889 | 406,301,004 | 384,416,004 | 406,307,817 |
| Discretion | 182,018 | 182,018 | 196,018 | 182,018 | 182,018 | 182,018 | 182,018 |
| | 406,553,022 | 387,803,022 | 406,553,022 | 406,551,907 | 406,483,022 | 384,598,022 | 406,489,835 |
| | 100.00% | 95.38% | 100.00% | 100.00% | 99.98% | 94.60% | 99.98% |
| Against or Withheld | 17,651 | 18,767,651 | 17,651 | 18,766 | 87,651 | 21,972,651 | 80,838 |
| | 17,651 | 18,767,651 | 17,651 | 18,766 | 87,651 | 21,972,651 | 80,838 |
| | 0.00% | 4.62% | 0.00% | 0.00% | 0.02% | 5.40% | 0.02% |
| Total | 406,570,673 | 406,570,673 | 406,570,673 | 406,570,673 | 406,570,673 | 406,570,673 | 406,570,673 |
| | 100.00% | 100.00% | 100.00% | 100.00% | 100.00% | 100.00% | 100.00% |
| | | | | | | | |
| Total Shares Is | ssued at 16th June | 2010 | | 675,102,783 | | | |
| | (% Votes cast by shareholders) | | | 60.22% | | | |



Cap-Oeste updated June 2010

PATAGONIA GOLD PLC

COMPANY OVERVIEW

A precious metals exploration company operating in the Argentine southern Patagonia provinces

February 2007, acquired highly prospective Santa Cruz exploration portfolio from Barrick Gold All expenditure requirements met 2 years ahead of obligation

To October 2009, delineated 891,003 oz of gold equivalent NI 43-101 compliant resource 88 % Indicated category and growing rapidly

DEVELOPMENT OBJECTIVES

(subject to permitting)

2010/11-Lomada-open pit/heap leach operation-21,000 oz gold p/a

2011/12-COSE-bulk sampling for metallurgical studies

2012/13-Cap Oeste-open pit/heap leach and underground operations

2013/14-Manchuria-underground operation

AREA OF OPERATION

Patagonia Gold through its 100% subsidiary Patagonia Gold S.A. (PGSA) operates in four of the Argentine Provinces in Patagonia

Total area held under license 7,364* km² No. of properties ~200

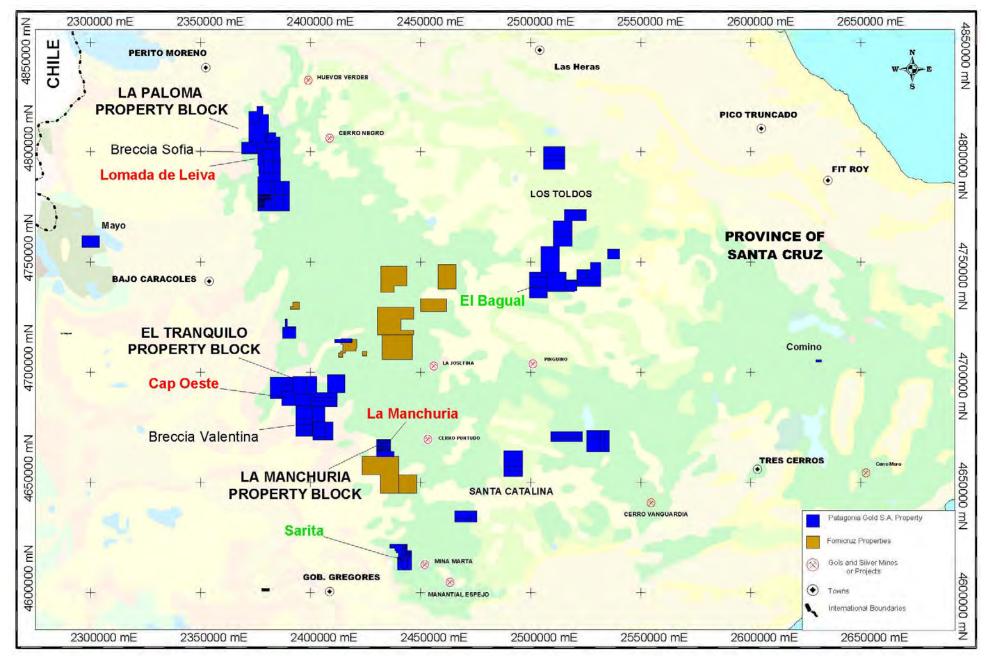
In 2009 PGSA formed a strategic partnership with Fomicruz SE, 90% PGSA 10% Fomicruz, into which PGSA contributed 100,000 ha of its most advanced properties and Fomicruz contributed 100,000 ha of exploration properties.


Chubut LA PALOMA PROPERTY BLOCK **HUEVOS VERDES** CERRO NEGRO -47.5 ° la iosefina EL TRANQUILO CERRO VANGUARI MINA MARTA MANANTIAL ESPEJO Deseado Massif Santa Cruz 200 kilometres

*As at 30 May 2010.


Note: The numbers and areas of properties shown above may vary from time to time as a result of acquisition, relinquishing and or conversion from exploration claims to mining claims

PGSA in SANTA CRUZ

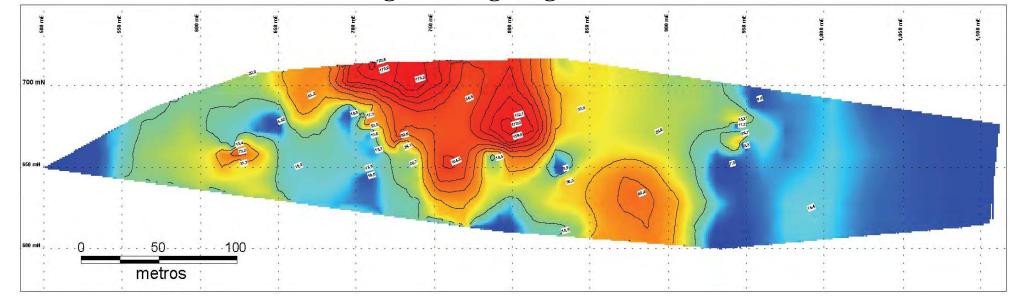




LOMADA de LEIVA PROJECT



Long section gold g/t x metres



LOMADA de LEIVA PROJECT

COMPLETED

•NI 43-101 Resource estimate at 0.30 grams per tonne of gold cut off

Measured and Indicated 161,347 oz gold

Inferred 73,726 oz gold

Total 235,073 oz gold

•Positive Scoping Study for an open pit/heap leach operation

Production 21,000 oz/y for mine life of 7 years

Low capital phased total cost of \$8.5 million

Low cash cost of \$299/oz

Project cash flow before tax \$63.6 million @ \$850/oz gold price

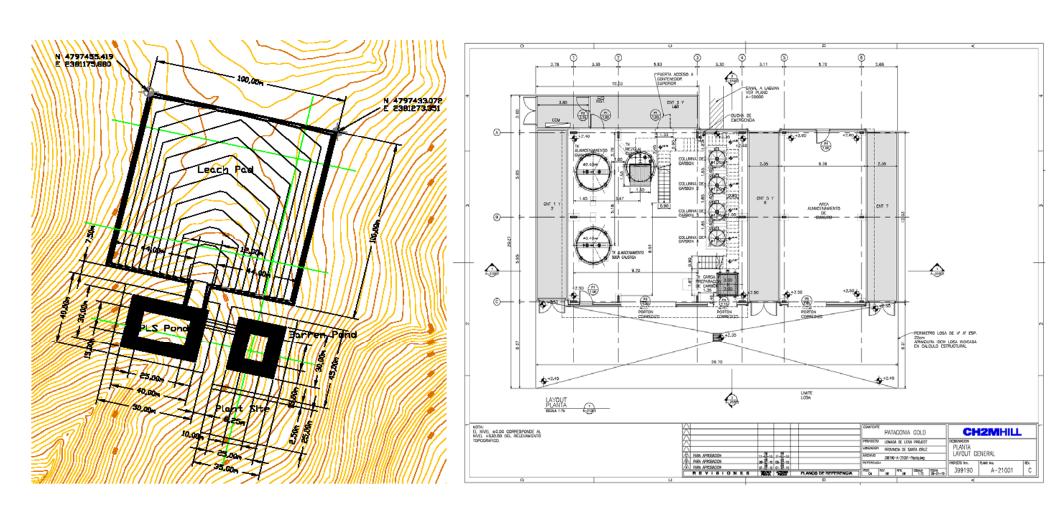
•EIA submitted, awaiting permitting

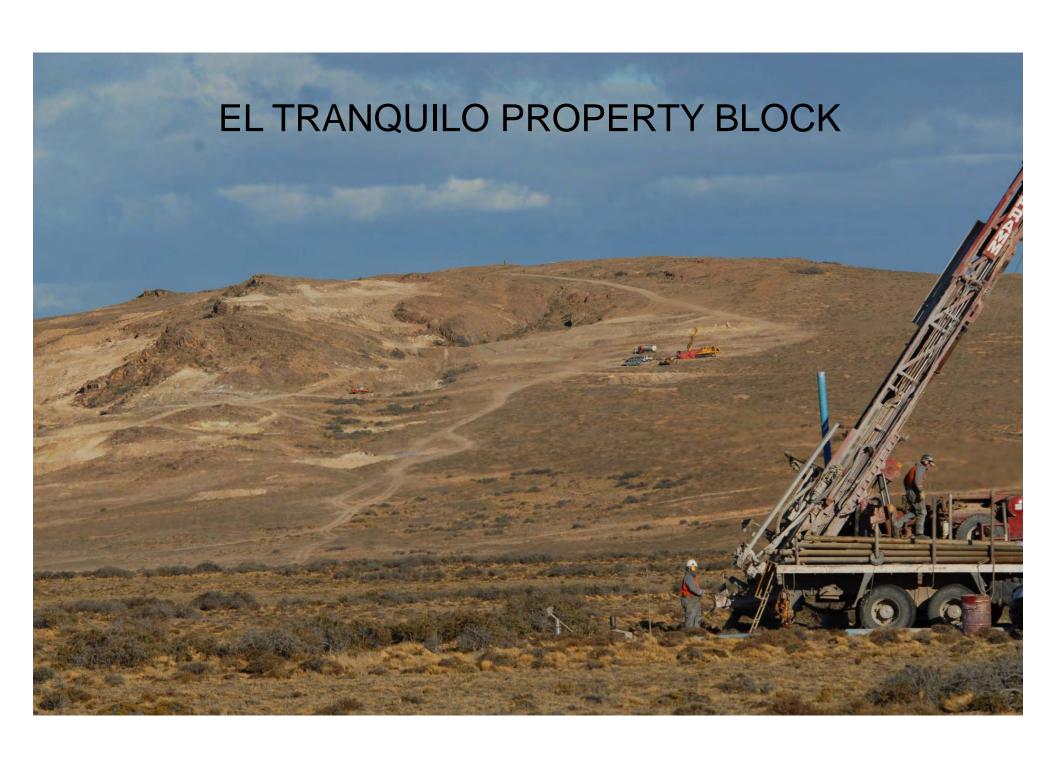
- •2010-Construction and production from 50,000 t trial heap leach operation
- •2011-Construction and production from main heap leach operation
 - -Follow up drilling on Lomada (open along strike and down dip) and adjacent Breccia Sofia prospect to expand resource

LOMADA de LEIVA PROJECT TRIAL HEAP LEACH OPERATION

Leach Pad Layout

Plant Facility Layout





COMPLETED

•NI 43-101 Resource estimate Oct 2009 at 0.30 grams per tonne of gold cut off

Indicated 362,040 oz gold 14,503,120 oz silver Inferred 46,090 oz gold 1,604,030 oz silver

Total gold equivalent (1 oz gold: 65 oz silver)

655,930 oz gold Eq

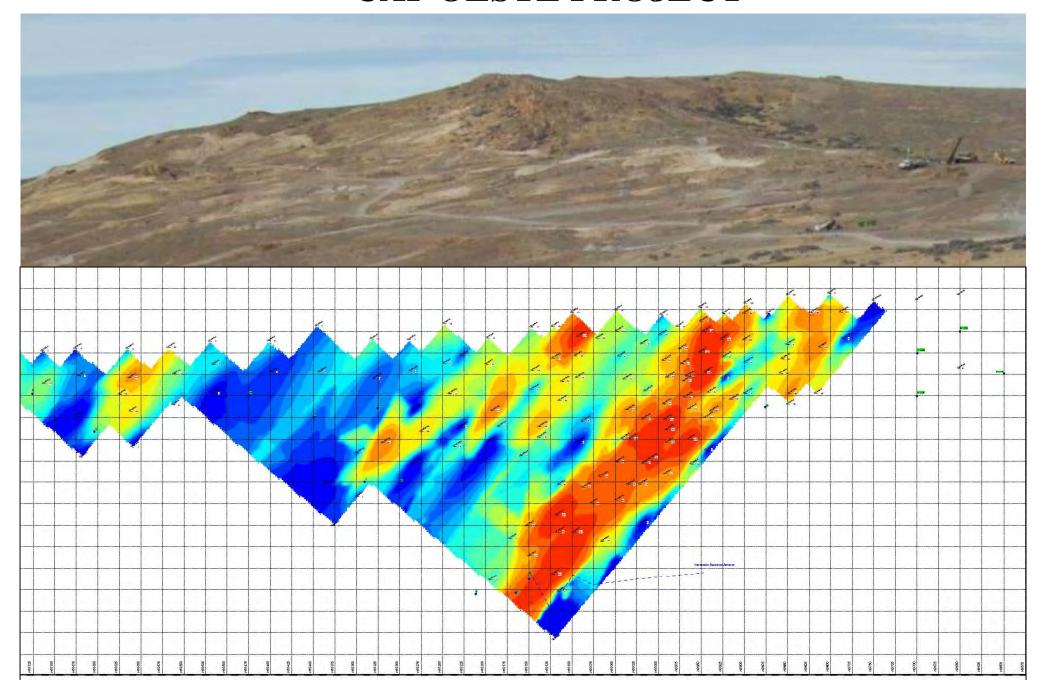
IN PROGRESS

•Scoping Study for completion in Q4 2010

To investigate combined open pit and underground mining together with various processing methods including heap leach

•Follow up drilling to enlarge resource (remains open along strike and down dip)


- •2011/12-Pre-feasibility and full feasibility studies
- •2012/14-Permitting, construction and production



Significant results

| Hole No. | From | Interval | Grade | Grade |
|----------|--------|----------|--------|--------|
| | metres | metres | Au g/t | Ag g/t |
| CO-016-D | 91.95 | 13.45 | 11.93 | 389 |
| CO-036-D | 47.1 | 12.3 | 14.03 | 56 |
| CO-054-D | 132 | 7 | 47.16 | 769 |
| CO-080-D | 161 | 27 | 7.88 | 122 |
| CO-099-D | 80.1 | 10.4 | 12.02 | 178 |
| CO-105-D | 186.95 | 17.8 | 15.18 | 157 |
| CO-108-D | 70.1 | 9.65 | 14.88 | 592 |
| CO-119-D | 258 | 13.2 | 14.45 | 186 |
| CO-123-D | 257.9 | 16.1 | 5.86 | 260 |
| CO-139-D | 244.7 | 11.8 | 15.21 | 203 |
| CO-144-D | 316 | 33 | 5.77 | 182 |
| CO-145-D | 271 | 29.9 | 7.81 | 315 |
| CO-155-D | 257.9 | 23.1 | 5.81 | 49 |
| CO-162-D | 353.30 | 7.70 | 26.07 | 1,322 |





CAP OESTE SOUTH EAST PROSPECT (COSE)

A high grade gold and silver shoot less than 2 kilometres SE along strike from Cap Oeste Deposit

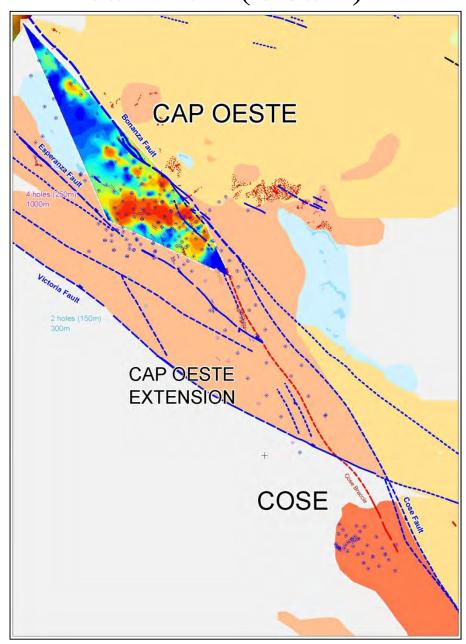
COMPLETED

•43 Drill holes for 10,270m

IN PROGRESS

- •3D modelling of ore shoot
- •NI 43-101 Resource estimate initiated

- **•2010/11**
 - •SAM (Sub Audio Magnetics) geophysical survey
 - •Further Resource based drilling
 - •Development drive for underground drilling and bulk metallurgical studies

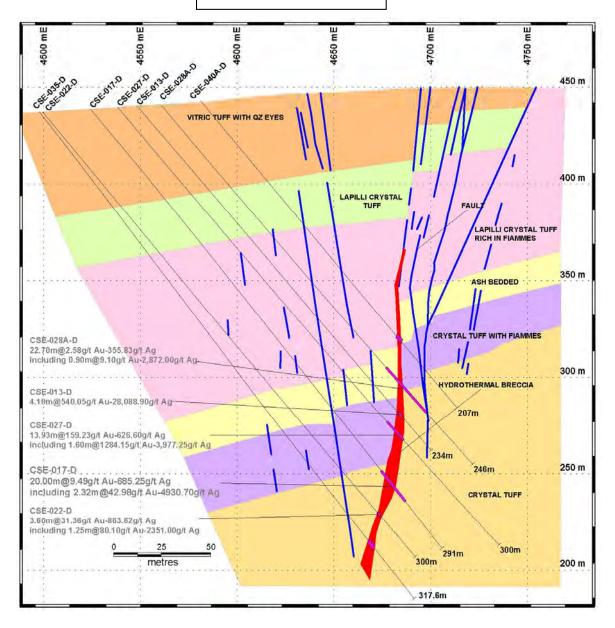


CAP OESTE SOUTH EAST PROSPECT (COSE)

Section 8595 N

Significant Intersections

| Drill hole No. | From | Interval | Grade | Grade |
|----------------|--------|----------|----------|---------|
| | metres | metres | Au g/t | Ag g/t |
| CSE-013-D | 208.3 | 4.1 | 540.05 | 28,089 |
| including | 208.3 | 0.9 | 166 | 5,464 |
| including | 209.2 | 0.8 | 402 | 23,341 |
| including | 210 | 0.85 | 2,030.40 | 106,507 |
| CSE-016-D | 151.3 | 7.7 | 4.56 | 163 |
| And | 163.8 | 1 | 18.7 | 346 |
| CSE-17-D | 244 | 13.83 | 13.07 | 908 |
| including | 244.78 | 2.32 | 42.98 | 4,931 |
| CSE-19-D | 179 | 1 | 11.1 | 1,612 |
| CSE-22-D | 269.9 | 3.6 | 31.36 | 864 |
| including | 269.9 | 1.25 | 80.1 | 2,351 |
| CSE-24-D | 240 | 3.3 | 23.94 | 373 |
| CSE-27-D | 214.17 | 13.93 | 159.23 | 627 |
| including | 219.2 | 1.6 | 1,284.15 | 3,977 |
| CSE-28-D | 188.6 | 0.9 | 9.1 | 2,872 |
| CSE-033-D | 269.50 | 5.00 | 17.63 | 335 |
| including | 269.50 | 2.00 | 36.25 | 689 |
| CSE-035-D | 285.08 | 3.12 | 16.92 | 237 |
| including | 286.60 | 1.60 | 27.03 | 410 |
| CSE-041-D | 297 | 2.10 | 18.07 | 619 |
| including | 298.00 | 0.50 | 72.50 | 1,449 |



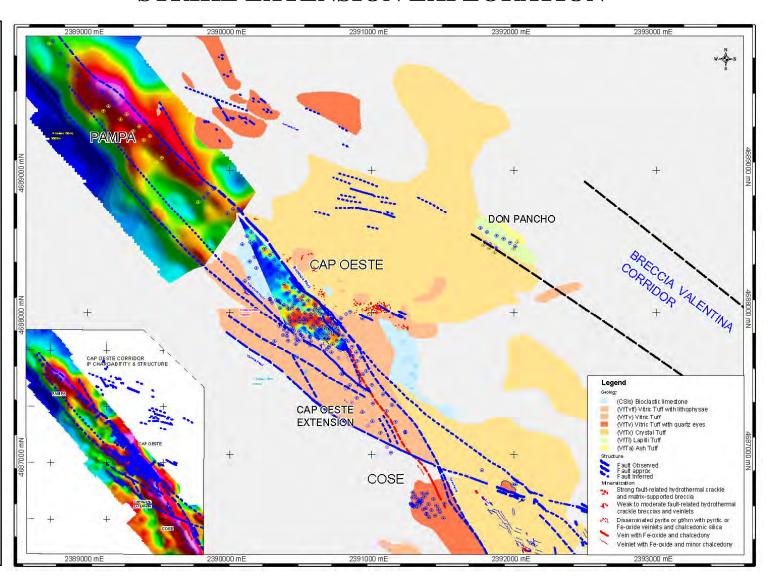
STRIKE EXTENSION EXPLORATION


La Pampa

Zone of intersection of the Bonanza fault structure and Don Pancho corridor Drill hole CX- 038 2.25 metres @ 5.71 g/t gold

Cap Oeste Extension

Pattern drilling along 1,500 metres of strike from Cap Oeste resource area to COSE prospect Hole CX-51-D reported: 8m @ 1.2g/t Au, 28g/t Ag in oxidised breccia





El TRANQUILO PROPERTY EXPLORATION

COMPLETED

Reconnaissance exploration, mapping trenching and drilling of 6 prospects with 29 holes for 2,817m including:

Don Pancho

DP-03 from 20m-5m @8.13g/t Au 138g/t Ag

Vetas Norte – Laguna

VN-001 from 35m-6m @ 0.84 g/t Au

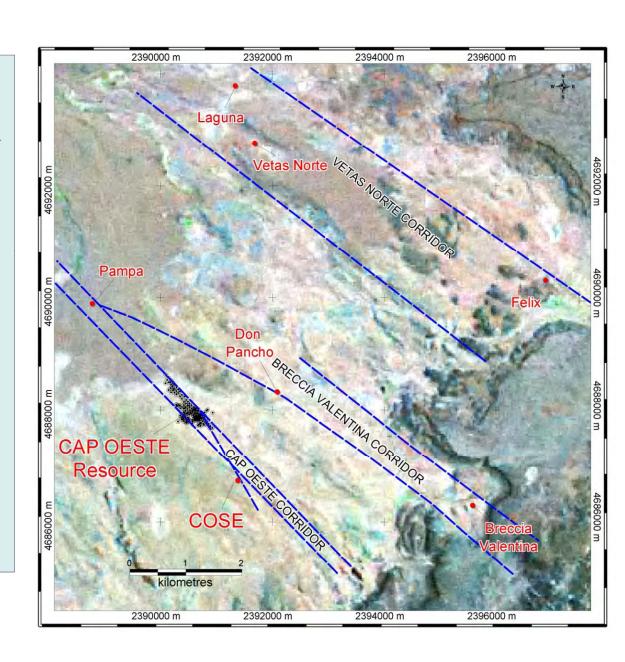
Felix

FLX-01-R from 19m-3m @ 21.7 g/t Au

Breccia Valentina

BVA-002-D from 26m-5.2m @ 3.35g/t Au

- •Further detailed geophysical survey
- •Follow-up drill programmes
- •Continue exploration on other claims





La MANCHURIA

High grade gold and silver prospect 50 kilometres SE of and within carting distance of the Cap Oeste Deposit

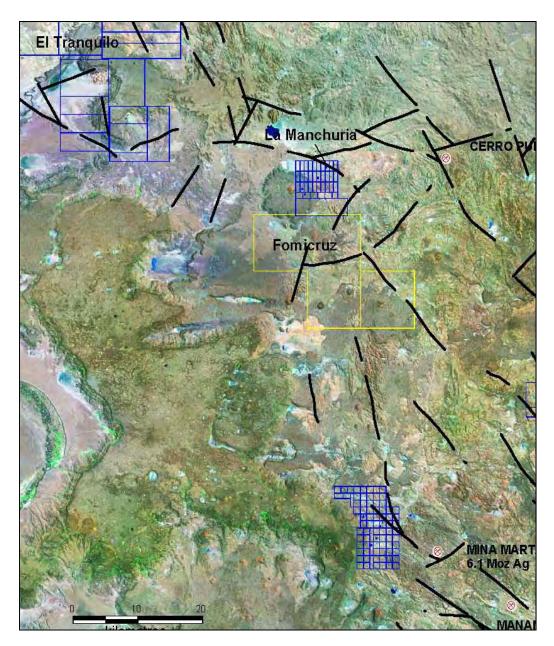
COMPLETED

•95 Drill holes for 17,853 metres

IN PROGRESS

•NI 43-101 Resource estimate for Q3 2010

- •2011/12 Scoping/feasibility studies
- •2013/14 Permitting construction and production
- •Detailed exploration and geophysics along strike
- •Follow up drilling to enlarge resource (remains open in all directions)




La MANCHURIA

Significant results

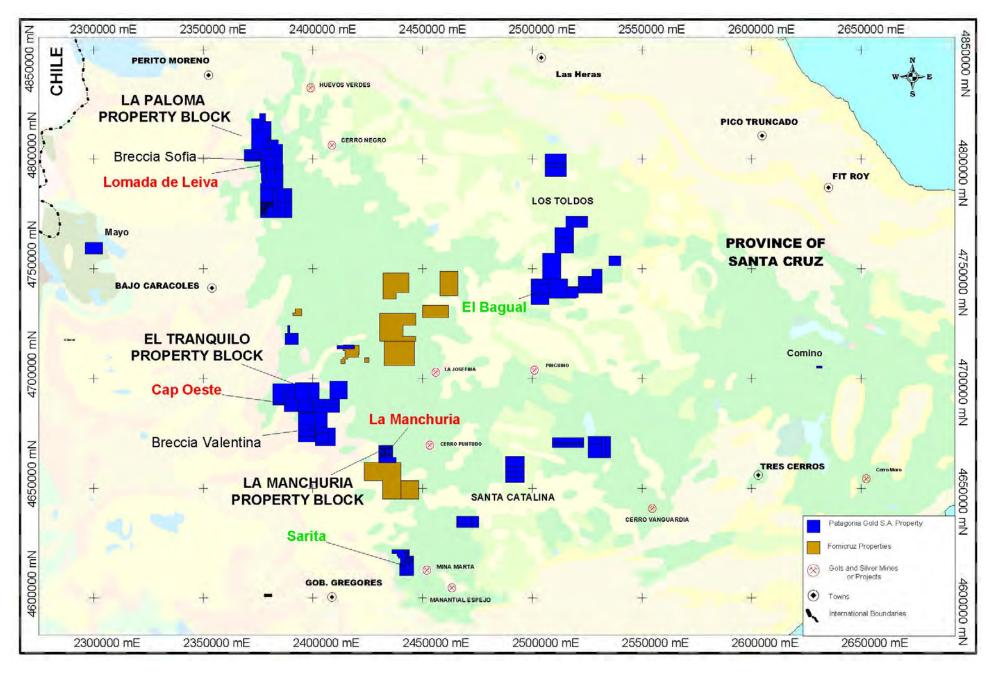
| Drill hole No. | From | Interval | Grade | Grade |
|----------------|--------|----------|--------|--------|
| | metres | metres | Au g/t | Ag g/t |
| LM-015-D | 60.70 | 1.00 | 20.10 | 23 |
| and | 95.25 | 1.20 | 58.90 | 4,150 |
| LM-020-D | 119.50 | 2.85 | 22.35 | 401 |
| LM-022-DR | 184.65 | 2.35 | 28.82 | 344 |
| LM-023-DR | 121.00 | 4.00 | 13.31 | 145 |
| LM-030-DR | 142.50 | 3.00 | 34.77 | 3,916 |
| LM-037-DR | 248.65 | 1.15 | 118.50 | 127 |
| LM-042-D | 105.50 | 1.55 | 257.79 | 4,237 |
| LM-045-D | 136.50 | 0.50 | 54.50 | 1,400 |
| LM-050-D | 46.70 | 0.65 | 6.63 | 4,190 |
| LM-051A-D | 138.20 | 1.50 | 34.00 | 33 |
| LM-056A-D | 125.00 | 0.50 | 180.00 | 2050 |
| LM-057-D | 131.50 | 2.10 | 102.97 | 135 |
| LM-060-D | 96.00 | 2.00 | 52.55 | 3,274 |
| LM-064A-D | 154.80 | 0.50 | 46.00 | 603 |
| LM-066-D | 85.60 | 0.90 | 41.90 | 88 |
| and | 112.70 | 1.50 | 42.67 | 589 |
| LM-068-D | 72.00 | 4.50 | 20.53 | 198 |
| LM-069-D | 133.00 | 1.60 | 22.60 | 61 |
| LM-070-D | 82.55 | 0.50 | 20.80 | 511 |
| LM-073A-D | 118.00 | 1.10 | 60.20 | 180 |
| LM-074-D | 145.00 | 1.75 | 19.95 | 379 |
| and | 156.20 | 1.25 | 49.44 | 253 |
| LM-075-D | 183.00 | 1.40 | 16.20 | 614 |
| LM-081-D | 71.20 | 1.50 | 23.73 | 1280 |
| including | 71.70 | 1.00 | 32.80 | 540 |
| LM-082-D | 44.45 | 1.05 | 12.80 | 9.4 |
| LM-083-D | 84.35 | 0.50 | 18.05 | 8960 |
| LM-084-D | 55.80 | 1.10 | 9.68 | 1720 |
| and | 73.00 | 0.50 | 51.40 | 300 |
| LM-088A-D | 3.15 | 0.50 | 17.25 | 3290 |
| LM-093A-D | 122.20 | 2.80 | 26.04 | 5224 |
| including | 122.20 | 0.50 | 145.00 | 28207 |
| and | 137.55 | 5.10 | 25.89 | 334 |
| including | 138.40 | 0.90 | 111.00 | 896 |
| LM-095-D | 133.10 | 0.60 | 9.55 | 1570 |

Drill hole location plan





Reconnaissance in SANTA CRUZ



Exploration in Santa Cruz

Sarita prospect

Lineaments from the Mina Martha trend can be traced on satellite imagery into the Sarita property.

Within the Sarita property several mineralised corridors have been identified that host quartz veins / breccia structures.

Rock chip samples have returned a host of anomalous gold samples with multigramm gold and extremely high grade silver which are currently being validated encouraging base metal values. all hosted in epithermal veins.

Mineralisation similar to the Las Calandrias Deposit encountered in a 80m x 350m corridor reports ~2.5g/t Au in wide spaced sampling

Trenching and sawn channel sampling is planned for Q3

El Bagual prospect

Historic rock chip samples up to 2.36 g/t gold.

PGSA sampling found multigram gold values with best sample returned up to 6.74 g/t Au.

Historic drilling did not fully tested the mineralised zone, though better results from five scout drilling reported: 25.15 m @ 0.68 g/t Au from 180.15 meters (including 2.3 m @ 2.7 g/t Au) and

45.60 m @ 0.48 g/t Au from 139 meters (including 2.0 m @ 1.21 g/t Au).

Intersections remain open at depth.

Exploration drill programme of 2,500m has been in cluded in the budget

KEY MILESTONES FOR 2010/2011

Lomada de Leiva

- •Complete permitting, open pit/trial heap leach operation (50,000 t)
- •Complete permitting and studies for the main open pit/trial heap leach operation

Cap Oeste

- •Complete scoping study
- •Continue expanding resource through drilling

COSE

- •Complete NI 43-101 compliant resource estimate
- •Continue expanding resource through drilling

La Manchuria

- •Complete NI 43-101 compliant resource estimate
- •Commence scoping study

Continue exploration and reconnaissance of the Santa Cruz property portfolio